CERTIFICATE OF TITLE AND PLAN SUBJECT SITE – 386 LEE ROAD WINTON







REGISTER SEARCH STATEMENT (Title Search) Transfer of Land Act 1958

Page 1 of 1

VOLUME 10032 FOLIO 617

Security no : 124098159946K Produced 07/06/2022 03:36 PM

LAND DESCRIPTION

Land in Plan of Consolidation 351488U. PARENT TITLES : Volume 09748 Folio 205 Volume 09748 Folio 207 Volume 09748 Folio 210 Volume 09748 Folio 212 Volume 09748 Folio 217 Volume 09758 Folio 183 Volume 09758 Folio 185 Volume 09983 Folio 478 to Volume 09983 Folio 479

REGISTERED PROPRIETOR

Estate Fee Simple Sole Proprietor LOCHARD ENERGY (IONA OPERATIONS) PTY LTD of LEVEL 10 2 SOUTHBANK BOULEVARD SOUTHBANK VIC 3006 AT933056G 11/01/2021

ENCUMBRANCES, CAVEATS AND NOTICES

Any encumbrances created by Section 98 Transfer of Land Act 1958 or Section 24 Subdivision Act 1988 and any other encumbrances shown or entered on the plan set out under DIAGRAM LOCATION below.

DIAGRAM LOCATION

SEE PC351488U FOR FURTHER DETAILS AND BOUNDARIES

ACTIVITY IN THE LAST 125 DAYS

NIL

-----END OF REGISTER SEARCH STATEMENT------

Additional information: (not part of the Register Search Statement)

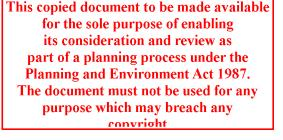
Street Address: 386 LEE ROAD WINTON VIC 3673

ADMINISTRATIVE NOTICES

 \mathtt{NIL}

eCT Control 19208S HWL EBSWORTH LAWYERS Effective from 11/01/2021

DOCUMENT END





Document Type	Plan
Document Identification	TP095167P
Number of Pages	1
(excluding this cover sheet)	
Document Assembled	07/06/2022 15:49

Copyright and disclaimer notice:

© State of Victoria. This publication is copyright. No part may be reproduced by any process except in accordance with the provisions of the Copyright Act 1968 (Cth) and for the purposes of Section 32 of the Sale of Land Act 1962 or pursuant to a written agreement. The information is only valid at the time and in the form obtained from the LANDATA® System. None of the State of Victoria, LANDATA®, Secure Electronic Registries Victoria Pty Ltd (ABN 86 627 986 396) as trustee for the Secure Electronic Registries Victoria Trust (ABN 83 206 746 897) accept responsibility for any subsequent release, publication or reproduction of the information.

The document is invalid if this cover sheet is removed or altered.

This copied document to be made available for the sole purpose of enabling its consideration and review as part of a planning process under the Planning and Environment Act 1987. The document must not be used for any purpose which may breach any convright

TITLE PLAN			EDITION 1	TP 095167P		
				Notations		
Location of Land Parish: WINT Township: Section: Crown Allotment: Crown Portion: 13 (Pa Last Plan Reference:	arts)		Any dimens distance sho description contained i Title and is information	o Dimensions ion and conne own is based or of the land	n the 1 as Law urvey been	
Derived From: VOL 1 Depth Limitation: NIL	0026 FOL 320		ANY REFERENCE TO MAP IN T THIS TITLE PLAN	HE TEXT MEANS THE DIAG	RAM SHOWN ON	
The easement State Electri Victoria gran No 4 (AP69331 AS TO THE LAND	SHOWN MARKED "E-1" in favour of T icity Commission nted in Book 711	of ADV	ERTISED PLAN	THIS PLAN HAS BE FOR THE LAND RE VICTORIA, FOR TI PURPOSES AS PA TITLES AUTOMATI COMPILED: VERIFIED:	EGISTRY, LAND TLE DIAGRAM RT OF THE LAND	
Gas and Fu	el Corporation ted in Book 758	of	16			
	, , ,	/	12			
	15.009	91.27 1/2° 38 - 21.1	54 24.68	**>		
	133.50 (4.37.19) (1.37.16 (4.37.19)	1 (2 pieces)	1/2° 3	8		
		52° ¹⁶ 13		Q		
		1 (2 pieces	S)			
	37/, 2920 20	10 .	K T		pose of enablir on and review a g process under ironment Act 1 t not be used fo	ig is the 987. ir any
		not impl	TABLE OF P NG: Where multiple parcels are r y separately disposable parcels u EL 1 = CP 13 (Parts)	eferred to or shown on this Til		
LENGTHS ARE IN METRES	Metres = 0.3048 x Feet Metres = 0.201168 x Links				Sheet 1 of 1 sheets	



REGISTER SEARCH STATEMENT (Title Search) Transfer of Land Act 1958

Page 1 of 1

VOLUME 10032 FOLIO 617

Security no : 124098159946K Produced 07/06/2022 03:36 PM

LAND DESCRIPTION

Land in Plan of Consolidation 351488U. PARENT TITLES : Volume 09748 Folio 205 Volume 09748 Folio 207 Volume 09748 Folio 210 Volume 09748 Folio 212 Volume 09748 Folio 217 Volume 09758 Folio 183 Volume 09758 Folio 185 Volume 09983 Folio 478 to Volume 09983 Folio 479

REGISTERED PROPRIETOR

Estate Fee Simple Sole Proprietor LOCHARD ENERGY (IONA OPERATIONS) PTY LTD of LEVEL 10 2 SOUTHBANK BOULEVARD SOUTHBANK VIC 3006 AT933056G 11/01/2021

ENCUMBRANCES, CAVEATS AND NOTICES

Any encumbrances created by Section 98 Transfer of Land Act 1958 or Section 24 Subdivision Act 1988 and any other encumbrances shown or entered on the plan set out under DIAGRAM LOCATION below.

DIAGRAM LOCATION

SEE PC351488U FOR FURTHER DETAILS AND BOUNDARIES

ACTIVITY IN THE LAST 125 DAYS

NIL

-----END OF REGISTER SEARCH STATEMENT------

Additional information: (not part of the Register Search Statement)


Street Address: 386 LEE ROAD WINTON VIC 3673

ADMINISTRATIVE NOTICES

 \mathtt{NIL}

eCT Control 19208S HWL EBSWORTH LAWYERS Effective from 11/01/2021

DOCUMENT END





Document Type	Plan
Document Identification	PC351488U
Number of Pages	2
(excluding this cover sheet)	
Document Assembled	07/06/2022 15:49

Copyright and disclaimer notice:

© State of Victoria. This publication is copyright. No part may be reproduced by any process except in accordance with the provisions of the Copyright Act 1968 (Cth) and for the purposes of Section 32 of the Sale of Land Act 1962 or pursuant to a written agreement. The information is only valid at the time and in the form obtained from the LANDATA® System. None of the State of Victoria, LANDATA®, Secure Electronic Registries Victoria Pty Ltd (ABN 86 627 986 396) as trustee for the Secure Electronic Registries Victoria Trust (ABN 83 206 746 897) accept responsibility for any subsequent release, publication or reproduction of the information.

The document is invalid if this cover sheet is removed or altered.

This copied document to be made available for the sole purpose of enabling its consideration and review as part of a planning process under the Planning and Environment Act 1987. The document must not be used for any purpose which may breach any convright

Delivered by LANDATA®, timestamp 07/06/2022 15:49 Page 1 of 2

PLAN OF CONSOLIDATION	LTO use only Plan Number EDITION 1 PC 351488U
Location of Land	Council Certificate and Endorsement
Parish: Winton Part of Crown Allotments: 19, 20, 22, 22A & 23 Township: Winton Section: 29 Part of Crown Allotments: 1, 2, 3, 4 & 5 Section: 30 Part of Crown Allotments: 1 & 2 LTO Base Record: Litho - Township Title Reference: C/T's 9758/183(Part), 9758/185(Part), 9748/205, 9748/207, 9748/210, 9748/212, 9748/217, 9983/478	Council Name: Shire of Benalla Ref: 1. This plan is certified under section 6 of the Subdivision Act 1988. 2. This plan is certified under section 11(7) of the Subdivision Act 1988. Bate of original certification under section 6 / / / - 3. This is a statement of compliance issued under section 21 of the Subdivision Act 1988. Council Delegate Council Seal Date 22/4/91
Last Plan Reference: Litho & Appn. No. 67457Y Postal Address: North west corner Hernans Road and (at time of subdivision) Hume Freeway, Winton 3673	Re-certified under section 11(7) of the Subdivision Act 1988. Council Delegate Council Seal
AMG Co-ordinates E 418100 ZONE: 55 (of approx. centre of N 5959800 land in plan)	Date / /

х

Depth Limitation : 15.24 metres below the surface - applies to CA 5 Section 29 only

Survey

 \subset

This plan is/is not based on survey and compiled from Appn. 67457Y and Roads Corporation SP's 16136^A, 16137^A & 16138

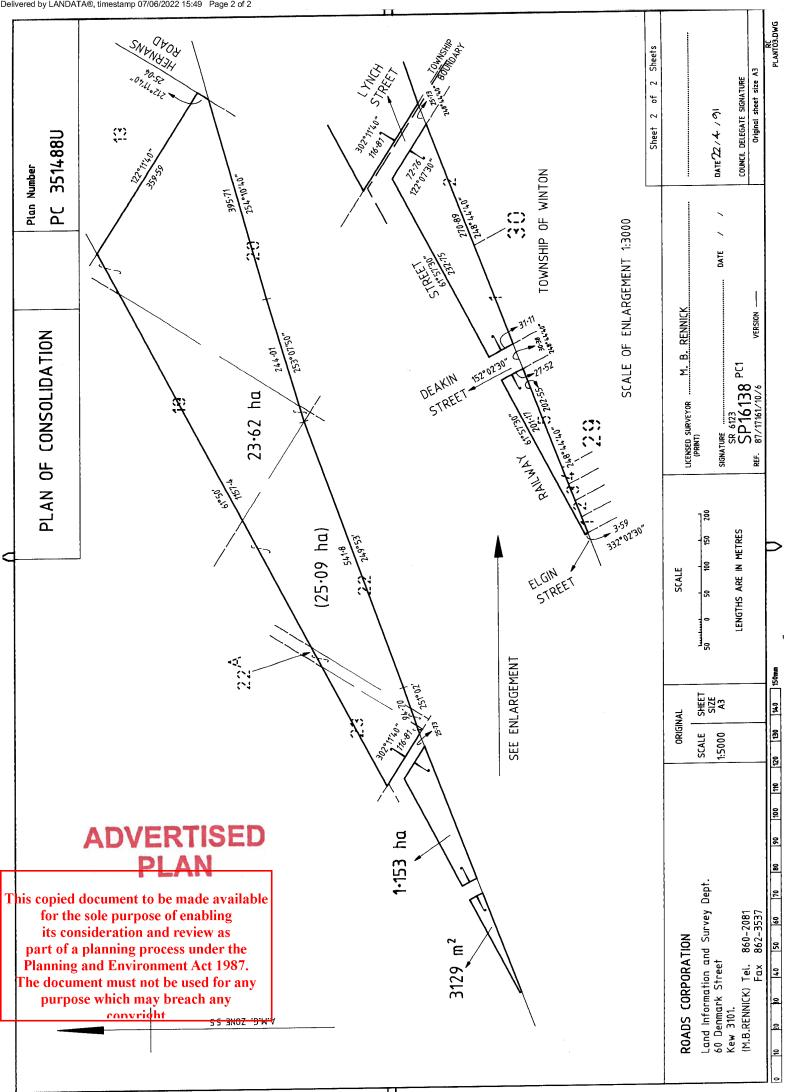
This survey has been connected to permanent marks no(s). 51 & 52 in Proclaimed Survey Area No. ——

This copied document to be made available for the sole purpose of enabling its consideration and review as part of a planning process under the Planning and Environment Act 1987. The document must not be used for any purpose which may breach any convright

ADVERTISED PLAN

Easement Information			LTO use only		
Legend:	A – Appurtenant Easement – E	- Encumbering Ease	ement R – Encumberi	ng Easement (Road)	-
					Statement of Compliance/ Exemption Statement
isement eference	Purpose	Width (Metres)	Origin	Land Benefited/In Favour Of	Received 🗹
			<u></u>		Date 10/7 /91
					LTO use only
					PLAN REGISTERED
					Time 7.10 👫
					Date 20 / 8 / 91
					and
					Assistant Registrar of Titles
					Sheet 1 of 2 Sheets
	ADS CORPORATION		Licensed surveyor (print)	M. B. RENNICK	
	t Information and Survey Dep Jenmark Street	ot.	SIGNATURE	DATE 8/4/91	DATE 22/ 4/91
Kew	3101.		SR 6123		COUNCIL DELEGATE SIGNATURE
(M.B	B.RENNICK) Tel. 860-2081 Fax 862-3537		87/17161/		Original sheet size A3





U

CERTIFICATE OF TITLE AND PLAN TRANSMISSION LINE ROUTE







REGISTER SEARCH STATEMENT (Title Search) Transfer of Land Act 1958

Page 1 of 1

VOLUME 10034 FOLIO 065

Security no : 124104059978G Produced 20/02/2023 11:57 AM

LAND DESCRIPTION

Lots 1 and 2 on Title Plan 572058L (formerly known as part of Crown Allotment 101B, part of Crown Allotment 102A Parish of Winton). PARENT TITLE Volume 08074 Folio 280 Created by instrument R283994Y 05/04/1991

REGISTERED PROPRIETOR

Estate Fee Simple Sol<u>e Proprietor</u>

R283994Y 05/04/1991

ENCUMBRANCES, CAVEATS AND NOTICES

Any encumbrances created by Section 98 Transfer of Land Act 1958 or Section 24 Subdivision Act 1988 and any other encumbrances shown or entered on the plan set out under DIAGRAM LOCATION below.

DIAGRAM LOCATION

SEE TP572058L FOR FURTHER DETAILS AND BOUNDARIES

ACTIVITY IN THE LAST 125 DAYS

NIL

DOCUMENT END

ADVERTISED PLAN



Document Type	Plan
Document Identification	TP572058L
Number of Pages	1
(excluding this cover sheet)	
Document Assembled	23/02/2023 13:17

Copyright and disclaimer notice:

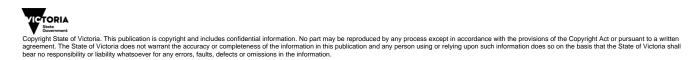
© State of Victoria. This publication is copyright. No part may be reproduced by any process except in accordance with the provisions of the Copyright Act 1968 (Cth) and for the purposes of Section 32 of the Sale of Land Act 1962 or pursuant to a written agreement. The information is only valid at the time and in the form obtained from the LANDATA® System. None of the State of Victoria, LANDATA®, Secure Electronic Registries Victoria Pty Ltd (ABN 86 627 986 396) as trustee for the Secure Electronic Registries Victoria Trust (ABN 83 206 746 897) accept responsibility for any subsequent release, publication or reproduction of the information.

The document is invalid if this cover sheet is removed or altered.

This copied document to be made available for the sole purpose of enabling its consideration and review as part of a planning process under the Planning and Environment Act 1987. The document must not be used for any purpose which may breach any convright

Delivered by LANDATA®, timestamp 23/02/2023 13:17 Page 1 of 1

TITLE PLAN			EDITION 1	TP 572058L
Location of Land				lotations
Parish: WINT Township: Section:	ON			
Crown Allotment: 101B Crown Portion:	(PT), 102A(PT)			
Last Plan Reference: Derived From: VOL Depth Limitation: NIL	10034 FOL 065		REFERENCE TO MAP IN THE	E TEXT MEANS THE DIAGRAM SHOWN ON
	Description of La	and / Easement Information		THIS PLAN HAS BEEN PREPARED
				FOR THE LAND REGISTRY, LAND VICTORIA, FOR TITLE DIAGRAM PURPOSES AS PART OF THE LAND TITLES AUTOMATION PROJECT COMPILED: 19/07/2000 VERIFIED: CP
	VERTISED)	/	
	PLAN			
	Englisher	Road States		2007 The state
	Contraction of the second	102 A		INT THE THE THE POOR
100 12	14-441 22110-5211 14-10-2211 14-10-2211		his copied document for the sole purp its consideration part of a planning Planning and Envir The document must purpose which n	and review as process under the conment Act 1987. not be used for any nay breach any
1		TOTAL AREA = 48·361	ים "	
	TABI	E OF PARCE	L IDENTIFIERS	
	WARNING: When	e multiple parcels are referred to ely disposable parcels under Sect	or shown on this Title Plan this	
	PARCEL 1 = CA		IST OF OF THE SALE OF LATIU ACT	
	PARCEL 2 = CA			
LENGTHS ARE IN METRES	Metres = 0.3048 x Feet Metres = 0.201168 x Links			Sheet 1 of 1 sheets



CROWN FOLIO STATEMENT

Page 1 of 1

VOLUME 11782 FOLIO 969 No CofT exists Security no : 124104060123Y Produced 20/02/2023 11:59 AM

CROWN FOLIO

LAND DESCRIPTION

Crown Allotment 2001 Parish of Winton. Created by instrument MI225676B 06/08/2016

CROWN LAND ADMINISTRATOR

SECRETARY TO THE DEPARTMENT OF ENVIRONMENT, LAND, WATER AND PLANNING of 8 NICHOLSON STREET EAST MELBOURNE VIC 3002 MI225676B 06/08/2016

STATUS, ENCUMBRANCES AND NOTICES

DIAGRAM LOCATION

SEE CD087039Q FOR FURTHER DETAILS AND BOUNDARIES

ACTIVITY IN THE LAST 125 DAYS

NIL

-----END OF CROWN FOLIO STATEMENT------

Additional information: (not part of the Crown Folio Statement)

Street Address: LEE ROAD WINTON VIC 3673

DOCUMENT END





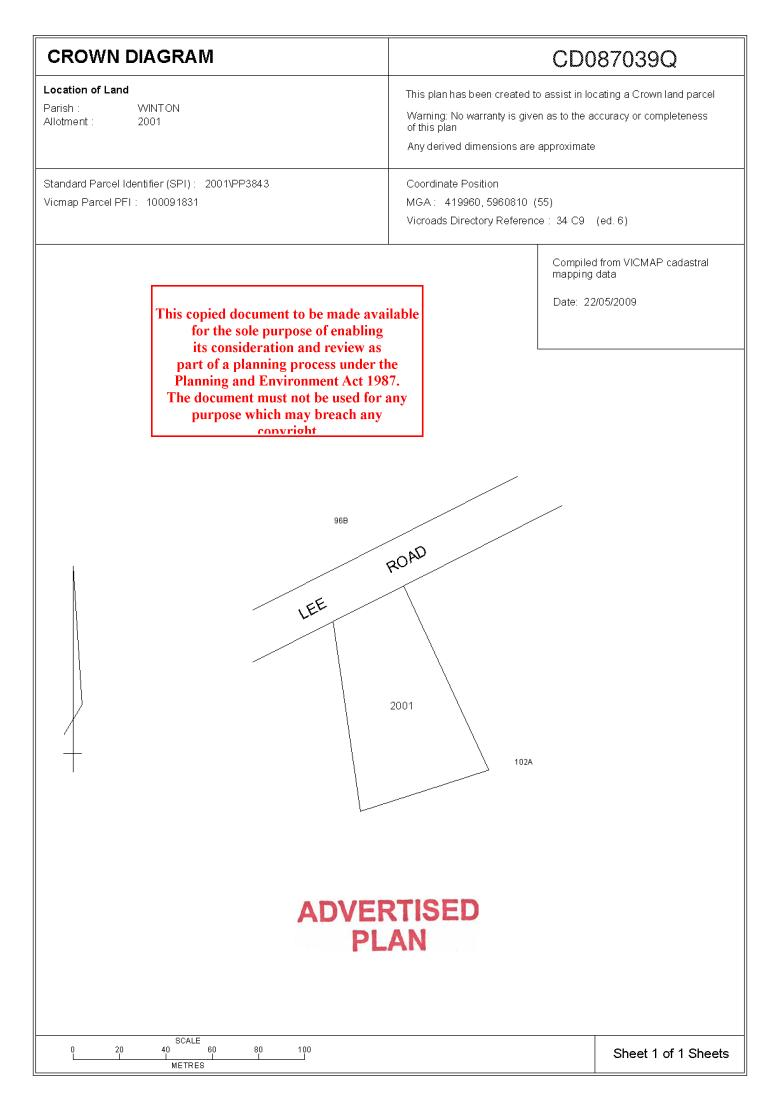
Document Type	Plan
Document Identification	CD087039Q
Number of Pages	1
(excluding this cover sheet)	
Document Assembled	23/02/2023 13:28

Copyright and disclaimer notice:

© State of Victoria. This publication is copyright. No part may be reproduced by any process except in accordance with the provisions of the Copyright Act 1968 (Cth) and for the purposes of Section 32 of the Sale of Land Act 1962 or pursuant to a written agreement. The information is only valid at the time and in the form obtained from the LANDATA® System. None of the State of Victoria, LANDATA®, Secure Electronic Registries Victoria Pty Ltd (ABN 86 627 986 396) as trustee for the Secure Electronic Registries Victoria Trust (ABN 83 206 746 897) accept responsibility for any subsequent release, publication or reproduction of the information.

The document is invalid if this cover sheet is removed or altered.

This copied document to be made available for the sole purpose of enabling its consideration and review as part of a planning process under the Planning and Environment Act 1987. The document must not be used for any purpose which may breach any convright





REGISTER SEARCH STATEMENT (Title Search) Transfer of Land Act 1958

Page 1 of 1

VOLUME 09059 FOLIO 755

Security no : 124104176271C Produced 23/02/2023 01:35 PM

LAND DESCRIPTION

Lot 1 on Plan of Subdivision 112969. PARENT TITLE Volume 06681 Folio 031 Created by instrument LP112969 29/11/1974

REGISTERED PROPRIETOR

Estate Fee Simple Sole Proprietor ADVERTISED PLAN

AS825241Y 17/12/2019

ENCUMBRANCES, CAVEATS AND NOTICES

MORTGAGE AS825242W 17/12/2019 AUSTRALIA AND NEW ZEALAND BANKING GROUP LTD

Any encumbrances created by Section 98 Transfer of Land Act 1958 or Section 24 Subdivision Act 1988 and any other encumbrances shown or entered on the plan or imaged folio set out under DIAGRAM LOCATION below.

DIAGRAM LOCATION

SEE LP112969 FOR FURTHER DETAILS AND BOUNDARIES

ACTIVITY IN THE LAST 125 DAYS

NIL

-----END OF REGISTER SEARCH STATEMENT-----

Additional information: (not part of the Register Search Statement)

Street Address: "MELLIODORA BANDB" 21 BOWERS ROAD WINTON VIC 3673

ADMINISTRATIVE NOTICES

NIL

eCT Control 16165A AUSTRALIA AND NEW ZEALAND BANKING GROUP LIMITED Effective from 17/12/2019

DOCUMENT END



REGISTER SEARCH STATEMENT (Title Search) Transfer of Land Act 1958

Page 1 of 1

VOLUME 09059 FOLIO 756

Security no : 124104176272A Produced 23/02/2023 01:35 PM

ADVERTISED

PLAN

LAND DESCRIPTION

Lot 2 on Plan of Subdivision 112969. PARENT TITLE Volume 06681 Folio 031 Created by instrument LP112969 29/11/1974

REGISTERED PROPRIETOR

Estate Fee Simple Sole Proprietor

AS825241Y 17/12/2019

ENCUMBRANCES, CAVEATS AND NOTICES

MORTGAGE AS825242W 17/12/2019 AUSTRALIA AND NEW ZEALAND BANKING GROUP LTD

Any encumbrances created by Section 98 Transfer of Land Act 1958 or Section 24 Subdivision Act 1988 and any other encumbrances shown or entered on the plan or imaged folio set out under DIAGRAM LOCATION below.

DIAGRAM LOCATION

SEE LP112969 FOR FURTHER DETAILS AND BOUNDARIES

ACTIVITY IN THE LAST 125 DAYS

NIL

-----END OF REGISTER SEARCH STATEMENT-----

Additional information: (not part of the Register Search Statement)

Street Address: "MELLIODORA BANDB" 21 BOWERS ROAD WINTON VIC 3673

ADMINISTRATIVE NOTICES

NIL

eCT Control 16165A AUSTRALIA AND NEW ZEALAND BANKING GROUP LIMITED Effective from 17/12/2019

DOCUMENT END



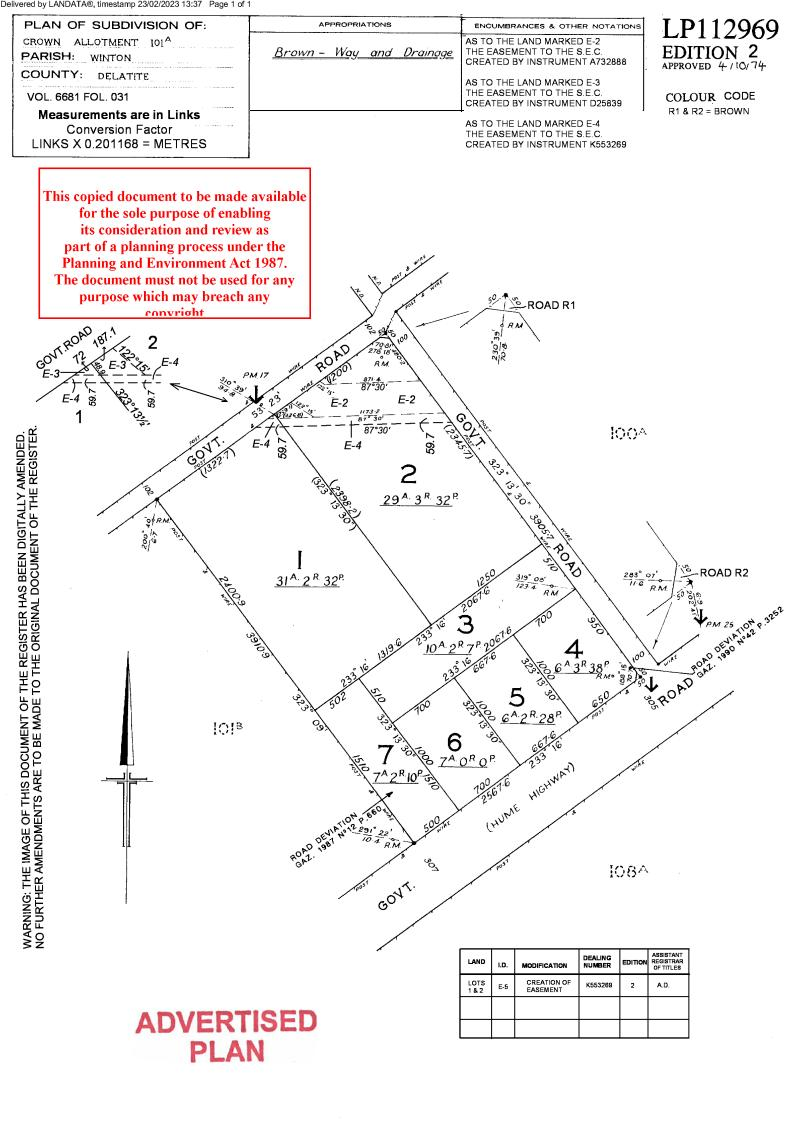
Document Type	Plan
Document Identification	LP112969
Number of Pages	1
(excluding this cover sheet)	
Document Assembled	23/02/2023 13:37

Copyright and disclaimer notice:

© State of Victoria. This publication is copyright. No part may be reproduced by any process except in accordance with the provisions of the Copyright Act 1968 (Cth) and for the purposes of Section 32 of the Sale of Land Act 1962 or pursuant to a written agreement. The information is only valid at the time and in the form obtained from the LANDATA® System. None of the State of Victoria, LANDATA®, Secure Electronic Registries Victoria Pty Ltd (ABN 86 627 986 396) as trustee for the Secure Electronic Registries Victoria Trust (ABN 83 206 746 897) accept responsibility for any subsequent release, publication or reproduction of the information.

The document is invalid if this cover sheet is removed or altered.

This copied document to be made available for the sole purpose of enabling its consideration and review as part of a planning process under the Planning and Environment Act 1987. The document must not be used for any purpose which may breach any convright





REGISTER SEARCH STATEMENT (Title Search) Transfer of Land Act 1958

Page 1 of 1

VOLUME 09612 FOLIO 942

Security no : 124104061023V Produced 20/02/2023 12:10 PM

LAND DESCRIPTION

Lot 1 on Title Plan 098336B (formerly known as part of Lot 1 on Plan of Subdivision 096511). PARENT TITLE Volume 08951 Folio 566 Created by instrument L494941H 05/02/1985

REGISTERED PROPRIETOR

Estate Fee Simple Sole Proprietor

W823551S 05/06/2000

ENCUMBRANCES, CAVEATS AND NOTICES

MORTGAGE W823552P 05/06/2000 COMMONWEALTH BANK OF AUSTRALIA

Any encumbrances created by Section 98 Transfer of Land Act 1958 or Section 24 Subdivision Act 1988 and any other encumbrances shown or entered on the plan set out under DIAGRAM LOCATION below.

DIAGRAM LOCATION

SEE TP098336B FOR FURTHER DETAILS AND BOUNDARIES

ACTIVITY IN THE LAST 125 DAYS

NIL

------END OF REGISTER SEARCH STATEMENT------

Additional information: (not part of the Register Search Statement)

Street Address: 6 BOWERS ROAD WINTON VIC 3673

ADMINISTRATIVE NOTICES

NIL

eCT Control 15940N COMMONWEALTH BANK OF AUSTRALIA Effective from 22/10/2016

DOCUMENT END





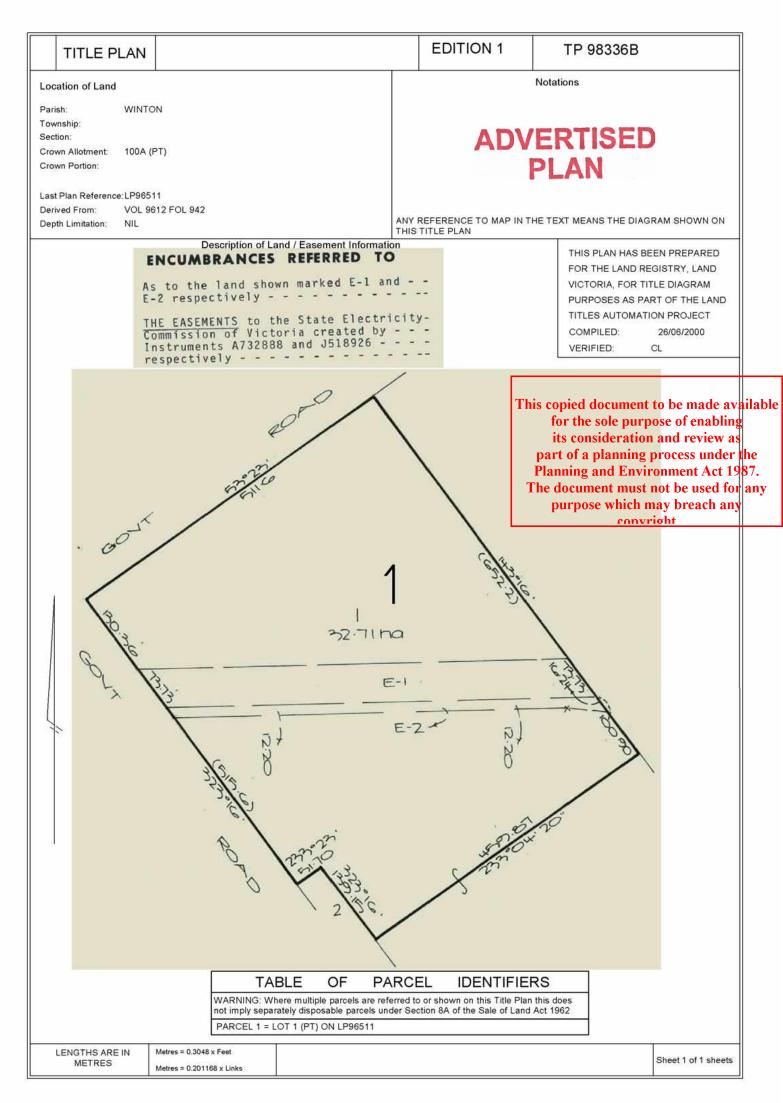
Document Type	Plan
Document Identification	TP098336B
Number of Pages	1
(excluding this cover sheet)	
Document Assembled	23/02/2023 13:42

Copyright and disclaimer notice:

© State of Victoria. This publication is copyright. No part may be reproduced by any process except in accordance with the provisions of the Copyright Act 1968 (Cth) and for the purposes of Section 32 of the Sale of Land Act 1962 or pursuant to a written agreement. The information is only valid at the time and in the form obtained from the LANDATA® System. None of the State of Victoria, LANDATA®, Secure Electronic Registries Victoria Pty Ltd (ABN 86 627 986 396) as trustee for the Secure Electronic Registries Victoria Trust (ABN 83 206 746 897) accept responsibility for any subsequent release, publication or reproduction of the information.

The document is invalid if this cover sheet is removed or altered.

This copied document to be made available for the sole purpose of enabling its consideration and review as part of a planning process under the Planning and Environment Act 1987. The document must not be used for any purpose which may breach any convright



right State of Victoria. No part of this publication may be reproduced except as permitted by the Copyright Act 1968 (Cth), to comply with a statutory requirement or pursuant to a written agreement. The information is only at the time and in the form obtained from the LANDATA REGD TM System. None of the State of Victoria, its agents or confractors, accepts responsibility for any subsequent publication or reproduction of the information.

The Victorian Government acknowledges the Traditional Owners of Victoria and pays respects to their ongoing connection to their Country, History and Culture. The Victorian Government extends this respect to their Elders, nt and emerging

REGISTER SEARCH STATEMENT (Title Search) Transfer of Land Act 1958

Page 1 of 2

VOLUME 10034 FOLIO 066

TORIA

Security no : 124104061176E Produced 20/02/2023 12:12 PM

This copied document to be made available for the sole purpose of enabling

its consideration and review as

part of a planning process under the

Planning and Environment Act 1987. The document must not be used for any

purpose which may breach any convright

PLAN

LAND DESCRIPTION

Lot 1 on Title Plan 102454D. PARENT TITLE Volume 08074 Folio 280 Created by instrument R283995V 05/04/1991

REGISTERED PROPRIETOR

Estate Fee Simple Sole Proprietor

AS387874U 26/07/2019

ENCUMBRANCES, CAVEATS AND NOTICES

CAVEAT AW340195V 06/12/2022 Caveator LIGHTSOURCE AUSTRALIA SPV 1 PTY LTD ACN: 623300970 Grounds of Claim ADVERTISED AGREEMENT WITH THE FOLLOWING PARTIES AND DATE. Parties THE REGISTERED PROPRIETOR(S) Date 25/02/2022 Estate or Interest LEASEHOLD ESTATE Prohibition ANY INSTRUMENT THAT AFFECTS MY/OUR INTEREST Lodged by THOMSON GEER Notices to

XIMENA ILICH of LEVEL 23 525 COLLINS STREET MELBOURNE VIC 3000

Any encumbrances created by Section 98 Transfer of Land Act 1958 or Section 24 Subdivision Act 1988 and any other encumbrances shown or entered on the plan set out under DIAGRAM LOCATION below.

DIAGRAM LOCATION

SEE TP102454D FOR FURTHER DETAILS AND BOUNDARIES

ACTIVITY IN THE LAST 125 DAYS

NUMBER		STATUS	DATE
AW340194X (E)	WITHDRAWAL OF CAVEAT	Registered	06/12/2022
AW340195V (E)	CAVEAT	Registered	06/12/2022

Additional information: (not part of the Register Search Statement)

Street Address: 116 LEE ROAD WINTON VIC 3673



Copyright State of Victoria. No part of this publication may be reproduced except as permitted by the Copyright Act 1968 (Cth), to comply with a statutory requirement or pursuant to a written agreement. The information is only valid at the time and in the form obtained from the LANDATA REGD TM System. None of the State of Victoria, its agents or contractors, accepts responsibility for any subsequent publication or reproduction of the information.

The Victorian Government acknowledges the Traditional Owners of Victoria and pays respects to their ongoing connection to their Country, History and Culture. The Victorian Government extends this respect to their Elders, past, present and emerging.

REGISTER SEARCH STATEMENT (Title Search) Transfer of Land Act 1958

Page 2 of 2

ADMINISTRATIVE NOTICES

NIL

eCT Control 23913V BRUCE LAW Effective from 01/11/2020

DOCUMENT END





Document Type	Plan
Document Identification	TP102454D
Number of Pages	2
(excluding this cover sheet)	
Document Assembled	23/02/2023 13:46

Copyright and disclaimer notice:

© State of Victoria. This publication is copyright. No part may be reproduced by any process except in accordance with the provisions of the Copyright Act 1968 (Cth) and for the purposes of Section 32 of the Sale of Land Act 1962 or pursuant to a written agreement. The information is only valid at the time and in the form obtained from the LANDATA® System. None of the State of Victoria, LANDATA®, Secure Electronic Registries Victoria Pty Ltd (ABN 86 627 986 396) as trustee for the Secure Electronic Registries Victoria Trust (ABN 83 206 746 897) accept responsibility for any subsequent release, publication or reproduction of the information.

The document is invalid if this cover sheet is removed or altered.

This copied document to be made available for the sole purpose of enabling its consideration and review as part of a planning process under the Planning and Environment Act 1987. The document must not be used for any purpose which may breach any convright

Delivered by LANDATA®, timestamp 23/02/2023 13:46 Page 1 of 2

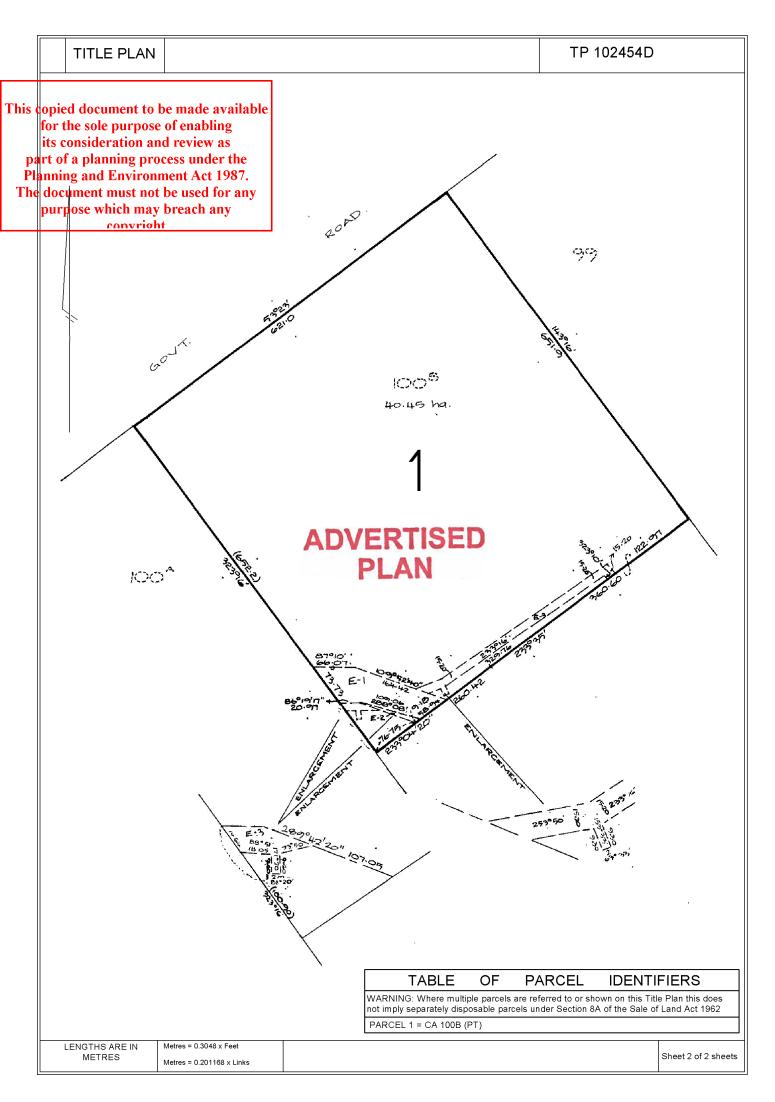
		EDITION 1	TP 102454D	
TITLE PLAN		Ebinion		
Location of Land Parish: WINTON		Notations		
Township: Section: Crown Allotment: 100B(PT)				
Crown Portion:				
Last Plan Reference:				
Derived From: VOL 10034 FOL 066 Depth Limitation: NIL		ANY REFERENCE TO MAP IN THE TEXT MEANS THE DIAGRAM SHOWN ON THIS TITLE PLAN		
ENCUMBRANCES REFERRED TO AS TO THE LAND SHOWN MARKED "E-1" "E-2" AND "E-3" THE EASEMENTS TO STATE ELECTRICITY COMMISSION OF VICTORIA CREATED BY INSTRUMENTS D399182 H912063 & J687044 RESPECTIVELY			FOR THE LAND REGISTRY, LAND VICTORIA, FOR TITLE DIAGRAM PURPOSES AS PART OF THE LAND TITLES AUTOMATION PROJECT COMPILED: 09/08/1999 VERIFIED: DB	
AD	VERTI	SED		

SEE SHEET 2 FOR DIAGRAM

This copied document to be made available for the sole purpose of enabling its consideration and review as part of a planning process under the Planning and Environment Act 1987. The document must not be used for any purpose which may breach any convright

LENGTHS ARE IN Metres = 0.3048 x Feet METRES Metres = 0.201168 x Links

Sheet 1 of 2 sheets





REGISTER SEARCH STATEMENT (Title Search) Transfer of Land Act 1958

Page 1 of 2

VOLUME 09361 FOLIO 522

Security no : 124104176989V Produced 23/02/2023 01:50 PM

LAND DESCRIPTION

Lots 1 and 2 on Title Plan 836611U. PARENT TITLE Volume 08701 Folio 777 Created by instrument H695657 24/09/1979

REGISTERED PROPRIETOR

Estate Fee Simple Joint Proprietors



M445634Q 28/08/1986

ENCUMBRANCES, CAVEATS AND NOTICES

CAVEAT AV244729D 19/01/2022

Caveator JOHN EDWARD BERNARD MCDONALD, NOLA MARGARET MCDONALD Grounds of Claim CHARGE CONTAINED IN AN AGREEMENT WITH THE FOLLOWING PARTIES AND DATE. Parties THE REGISTERED PROPRIETOR(S) This copied document to be made available Date for the sole purpose of enabling 21/12/2021 Estate or Interest its consideration and review as INTEREST AS CHARGEE part of a planning process under the Prohibition Planning and Environment Act 1987. ABSOLUTELY The document must not be used for any Lodged by purpose which may breach any HDC LEGAL convright Notices to

MATTHEW JAMES SUSSMILCH of 2 BRIDGE STREET BENALLA VIC 3672

Any encumbrances created by Section 98 Transfer of Land Act 1958 or Section 24 Subdivision Act 1988 and any other encumbrances shown or entered on the plan set out under DIAGRAM LOCATION below.

DIAGRAM LOCATION

SEE TP836611U FOR FURTHER DETAILS AND BOUNDARIES

ACTIVITY IN THE LAST 125 DAYS

NIL

----- END OF REGISTER SEARCH STATEMENT------

Additional information: (not part of the Register Search Statement)

ADMINISTRATIVE NOTICES

NIL Title 9361/522



REGISTER SEARCH STATEMENT (Title Search) Transfer of Land Act 1958

Page 2 of 2

eCT Control 19629R HDC LEGAL Effective from 26/02/2021

DOCUMENT END





Document Type	Plan
Document Identification	TP836611U
Number of Pages	2
(excluding this cover sheet)	
Document Assembled	23/02/2023 13:52

Copyright and disclaimer notice:

© State of Victoria. This publication is copyright. No part may be reproduced by any process except in accordance with the provisions of the Copyright Act 1968 (Cth) and for the purposes of Section 32 of the Sale of Land Act 1962 or pursuant to a written agreement. The information is only valid at the time and in the form obtained from the LANDATA® System. None of the State of Victoria, LANDATA®, Secure Electronic Registries Victoria Pty Ltd (ABN 86 627 986 396) as trustee for the Secure Electronic Registries Victoria Trust (ABN 83 206 746 897) accept responsibility for any subsequent release, publication or reproduction of the information.

The document is invalid if this cover sheet is removed or altered.

This copied document to be made available for the sole purpose of enabling its consideration and review as part of a planning process under the Planning and Environment Act 1987. The document must not be used for any purpose which may breach any convright

NOTATIONS NOTATIONS NOTATIONS PARSE: WINTON TOWNSHP: SECTION: 1078 (PT), 1070 (PT) CROWN PORTON: CROWN PO	TITLE PLAN			N	EDITION 2 TP836611		
E. ENCLIMBERING LASEMENT R. ENCLIMBERING LASEMENT (ROAD). A. APPURTENANT LASEMENT Destinution of Clearing (Normal) E. ENCLIMBERING LASEMENT R. ENCLIMBERING LASEMENT (ROAD). A. APPURTENANT LASEMENT Destinution of Clearing (Normal) E.1.E.3 Distribution of Electricity (Overnead) 14 AU009263X Ausnet Electricity Services Py Lisb Checkad by: Eskidance Distribution of Electricity (Overnead) 14 AU009263X Ausnet Electricity Services Py Lisb Destinution of Electricity (Normission of Viciotis Destinution of Electricity Size Electricity Commission of Viciotis Destinution of Electricity (Normission of Viciotis Destinution of Electricity (Normission of Viciotis This copied document to be made available for the sole purpose of enabling its casideration and review as purpose which may breach any conversion Provide The document was to be used for any conversion Minitor of planning process under the Planning and Environment Act 1987. The document was to be used for any conversion The document was the used for any conversion The the the the the the the plant The the the the the the the plant Minitor of planning process under the Planning and Environment Act 1987. The document was the the the the the the plant The the the the the the plant The the the the the plant The the the the the plant Minitor of the the the the the the Plant The the the the the the the the the the plant The the the the the the the the plant<	PARISH: TOWNSH SECTION CROWN CROWN LAST PLA DERIVED	DCATION OF LAND RISH: WINTON WNSHIP: CCTION: 107B (PT), 107C (PT) ROWN ALLOTMENT: ROWN PORTION: ST PLAN REFERENCE: RIVED FROM: VOL 9361 FOL 522			VERTISED		
Moteons E1, E3 E2, E3 Distribution of Electricity (Overhead) 14 See Deg Ausonet Electricity Services Bise Electricity Commission of Vicions Checked by: Bise Electricity Services Deg Deg This copied document to be made available for the sole purpose of enabling its consideration and review as part of a planning process under the Planning and Environment Act 1987. The document must not be used for any purpose which may breach any convribit Mathematication and review as purpose which may breach any convribit Mathematication (Mathematication) Mathematication (Mathematication) Mathematication (Mathematication) Mathematication (Mathematication) Mathematication) Mathematication Mathematication Mathematication Mathematication) Mathematication Mathematication Mathematication Mathematication Mathematication Mathematication Mathematication Mathematication	E - EN	CUMBERING EA					BY LAND VICTORIA FOR
E2,E3 Transmission of Electricity Sage Dig H912061 State Electricity of Victoria Discussion of Victoria This copied document to be made available for the sole purpose of enabling its consideration and review as part of a planning process under the Planning and Environment Act 1987. The document must not be used for any purpose which may breach any converted Image: Discussion of Planning Process under the planning its consideration and review as part of a planning process under the planning and Environment Act 1987. The document must not be used for any converted Image: Discussion of Planning Process under the planning and Environment Act 1987. The document must not be used for any converted Image: Discussion of Planning Process under the planning and Environment Act 1987. The document must not be used for any converted Image: Discussion of Planning Process under the planning of the planning process under the planning process under the planning of the planning process under the planning of the planning process under the planning pro		Pur	pose			Land benefited / In favo	ur of
This copied document to be made available for the sole purpose of enabling its consideration and review as part of a planning process under the Planning and Environment Act 1987. The document must not be used for any purpose which may breach any converide Image: Convertige of the sole of the sol		(Overh	ead)	See	H912061	Pty Ltd State Electricity Comm	ission Date: 25/2/2021
	This copied document to be made available for the sole purpose of enabling its consideration and review as part of a planning process under the Planning and Environment Act 1987. The document must not be used for any purpose which may breach any convribit					E-3 THE E-2 TOTAL AF	REA = 15.30ha
	LENGTHS ARE IN METRES SCALE DEALING / FILE No: GOVERNMENT GAZET					TE No:	DEALING CODE: SHEET 1 OF 1

RECORD OF ALL AD	ATION TAE	TO THE PLAN	PI	LAN N	UM	BE	R
A	DVERTIS	ED		TP836	6611	IU	
WARNING: THE II NO FURTHER AM	MAGE OF THIS DOCL IENDMENTS ARE TO	JMENT OF THE REGIS BE MADE TO THE ORI	TER HAS B IGINAL DOO	EEN DIGITALLY CUMENT OF TH	Y AMEND	ED. TER.	-
AFFECTED LAND/PARCEL	LAND/PARCEL IDENTIFIER CREATED	MODIFICATION	1	DEALING NUMBER	DATE	EDITION NUMBER	ASSISTANT REGISTRAR OF TITLES
LOTS 1 & 2	E-1, E-3	CREATION OF EASE	EMENT	AU009263X	3/2/2021	2	HS
ppied document to b or the sole purpose							
its consideration and of a planning prod nning and Environn	d review as cess under the						
document must not purpose which may	be used for any breach any						



REGISTER SEARCH STATEMENT (Title Search) Transfer of Land Act 1958

Page 1 of 1

VOLUME 08606 FOLIO 400

Security no : 124104061445M Produced 20/02/2023 12:16 PM

LAND DESCRIPTION

Lot 1 on Title Plan 381841J (formerly known as part of Crown Allotment 107B Parish of Winton). PARENT TITLE Volume 05378 Folio 437 Created by instrument C390735 22/12/1965

REGISTERED PROPRIETOR

Estate Fee Simple Sole Proprietor GPU POWERNET PTY LTD of LEVEL 8 1 SPRING ST MELBOURNE 3000 V124589S 02/12/1997

ENCUMBRANCES, CAVEATS AND NOTICES

Any encumbrances created by Section 98 Transfer of Land Act 1958 or Section 24 Subdivision Act 1988 and any other encumbrances shown or entered on the plan set out under DIAGRAM LOCATION below.

DIAGRAM LOCATION

SEE TP381841J FOR FURTHER DETAILS AND BOUNDARIES

ACTIVITY IN THE LAST 125 DAYS

NIL

Additional information: (not part of the Register Search Statement)

Street Address: 17 GLENWEST LANE WINTON VIC 3673

DOCUMENT END





Document Type	Plan
Document Identification	TP381841J
Number of Pages	1
(excluding this cover sheet)	
Document Assembled	23/02/2023 13:56

Copyright and disclaimer notice:

© State of Victoria. This publication is copyright. No part may be reproduced by any process except in accordance with the provisions of the Copyright Act 1968 (Cth) and for the purposes of Section 32 of the Sale of Land Act 1962 or pursuant to a written agreement. The information is only valid at the time and in the form obtained from the LANDATA® System. None of the State of Victoria, LANDATA®, Secure Electronic Registries Victoria Pty Ltd (ABN 86 627 986 396) as trustee for the Secure Electronic Registries Victoria Trust (ABN 83 206 746 897) accept responsibility for any subsequent release, publication or reproduction of the information.

The document is invalid if this cover sheet is removed or altered.

This copied document to be made available for the sole purpose of enabling its consideration and review as part of a planning process under the Planning and Environment Act 1987. The document must not be used for any purpose which may breach any convright

	TITLE PLAN			EDITION 1	TP 381841J	ſ
Pari Tow Sect Crov Crov Last	nship: tion: wn Allotment: 107B(P wn Portion: : Plan Reference:	T) 106 FOL 400		Y REFERENCE TO MAP IN TH	Notations HE TEXT MEANS THE DIAG THIS PLAN HAS BE FOR THE LAND RE VICTORIA, FOR TH	EEN PREPARED GISTRY, LAND
			RTISED LAN		PURPOSES AS PA TITLES AUTOMATI COMPILED: VERIFIED: HG	RT OF THE LAND ON PROJECT 04/04/2000
	for the sole p its considera part of a plann Planning and E The document m purpose whi	hent to be made available purpose of enabling ation and review as ing process under the nvironment Act 198 bust not be used for a ch may breach any breach	$\frac{10}{16}$	Gov 14305210	POAr	5
			re multiple parcels are referred to tely disposable parcels under Se	o or shown on this Title Plan th	is does	
L	ENGTHSAREIN	Metres = 0,3048 x Feet Metres = 0,201168 x Links				Sheet 1 of 1 sheets